





Ocean Colour Short Course:



Introducing the Sentinel-3 satellites and their applications for marine monitoring.

Lauren Biermann & Olly Clements







COCCAPICUS Europe's eyes on Earth

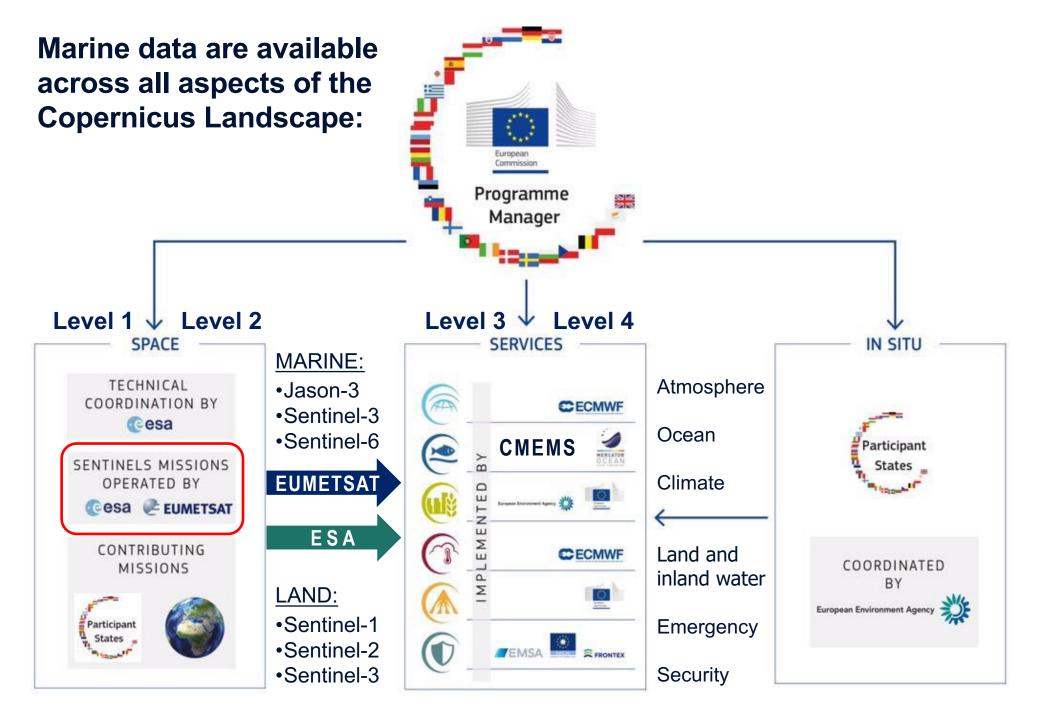
The Copernicus Programme:

- The European Commission funds & manages the Copernicus Programme.
- Segments shared by the European Organisation for the Exploitation of Meteorological Satellites (EUMETSAT) and the European Space Agency (ESA): 1. Space
 - 2. Services
 3. In situ



European Commission









S-3

- Terrestrial mission with some marine applications.
- Active sensor.
- Radar.
- Max ~10 m spatial resolution.
- No ocean colour!
- Level 1 data, Level 2 products.

- **Terrestrial mission** with some marine applications.
- Passive sensor.
- Optical.
- Max 10 m spatial resolution.
- Derived Ocean Colour.
- Level 1C and Level 2 data.

- Dedicated Marine Mission.
- Mix of passive & active sensors.
- Optical, IR radiometer, plus radar altimeter.
- Ocean Colour 300 m spatial resolution data.
- Level 1 data as well as Level 2 data and products.

sentinel-3

→ A BIGGER PICTURE FOR COPERNICUS



Marine Mission Sentinel-3

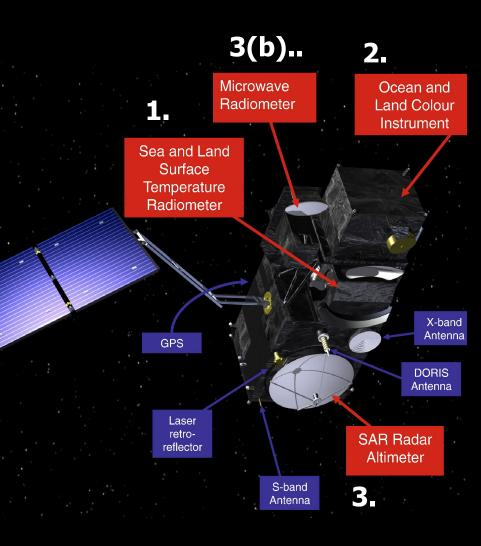
Sentinel-3 is the 'Blue Sentinel' thanks to its suite of ocean observing instruments.

- The mission's main objective is to deliver seasurface topography, sea-surface temperature and ocean colour.
- Sentinel-3 (and all Sentinels) fly in pairs (constellation).
- Two-day global coverage of optical data.



EUMETSAT Sentinel-3: Our 'Blue Sentinel'

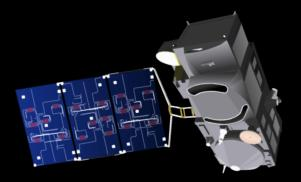
- Sentinel-3A launched in Feb 2016
 & Sentinel-3B launched April 2018
- Sentinel-3 has 3 EO data sensors:
 - SLSTR (SST)
 OLCI (Ocean Colour)
 SRAL (Altimetry)
- EUMETSAT operates the Sentinel-3 satellites.
- Copernicus Marine Data Service conducts marine data processing and dissemination.





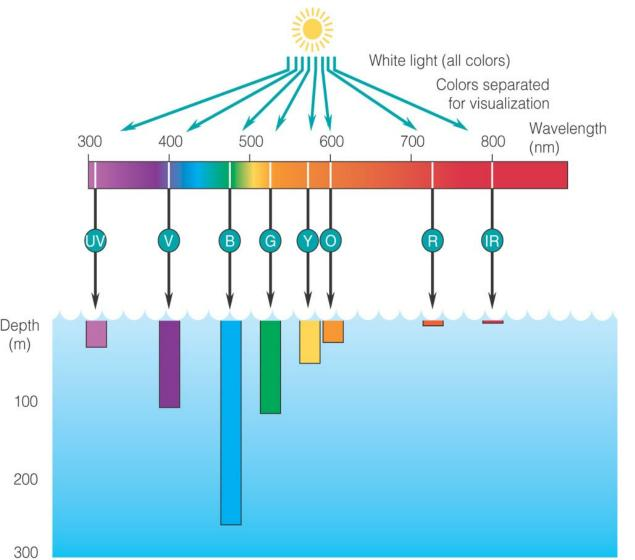
Ocean Colour

2-



Animation: NASA Visualisation Studio

What is Ocean Colour?



When sunlight hits the ocean, some is reflected back, but most penetrates the surface and interacts with water molecules.

- ≻Longer wavelengths of light (green → NIR) are absorbed
- The remaining light we see is composed of the shorter wavelengths (blue).

River Estuary

Atlantic Ocean

North Sea Bloom


Florida Red Tide

Ocean Colour – Inherent Optical Properties

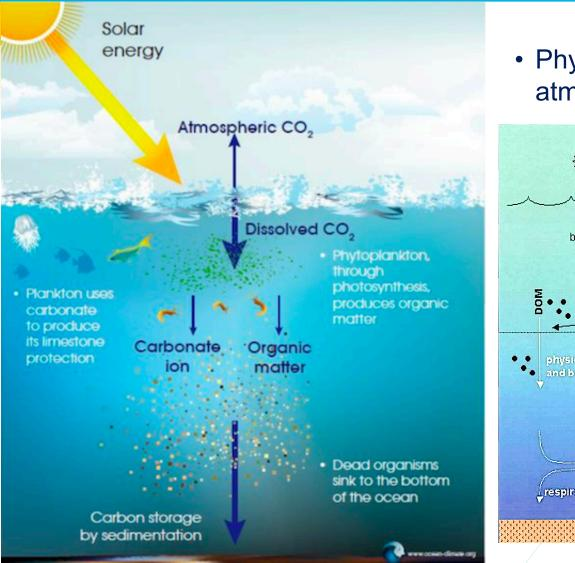
- Particles suspended in water increases scattering of incoming sunlight.
 - \circ Runoff from land / rivers.
 - Coloured Dissolved
 Organic Matter (CDOM)
 aka Gelbstoff.
 - \circ Resuspended sediment.
 - o Phytoplankton!



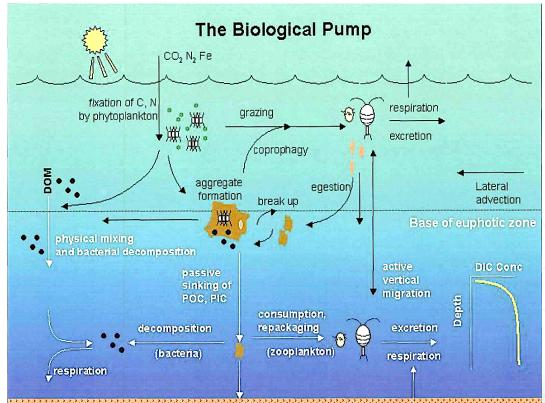
Microscopic, unicellular drifting plants




Simplified Biological Carbon Pump




 Phytoplankton transfer CO² from the atmosphere to the ocean.










Spectral resolution: 21 spectral bands from visible into SWIR.
Good Signal to Noise Ratio (SNR) for ocean applications.
Push-broom imaging spectrometer with 5 cameras.

OLCI ocean colour Instrument:

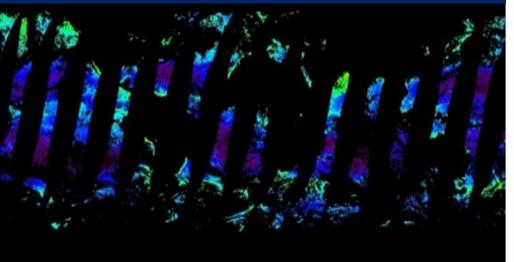
- Swath width: 1 270 km.
- Spatial resolution: 300m full resolution (FR) granules, 1km reduced resolution (RR).

Earth is Cloudy!




The Sentinel-3A & S-3B constellation:

Sentinel-3A only – 1 day OLCI




S-3A + S-3B - 2 day OLCI



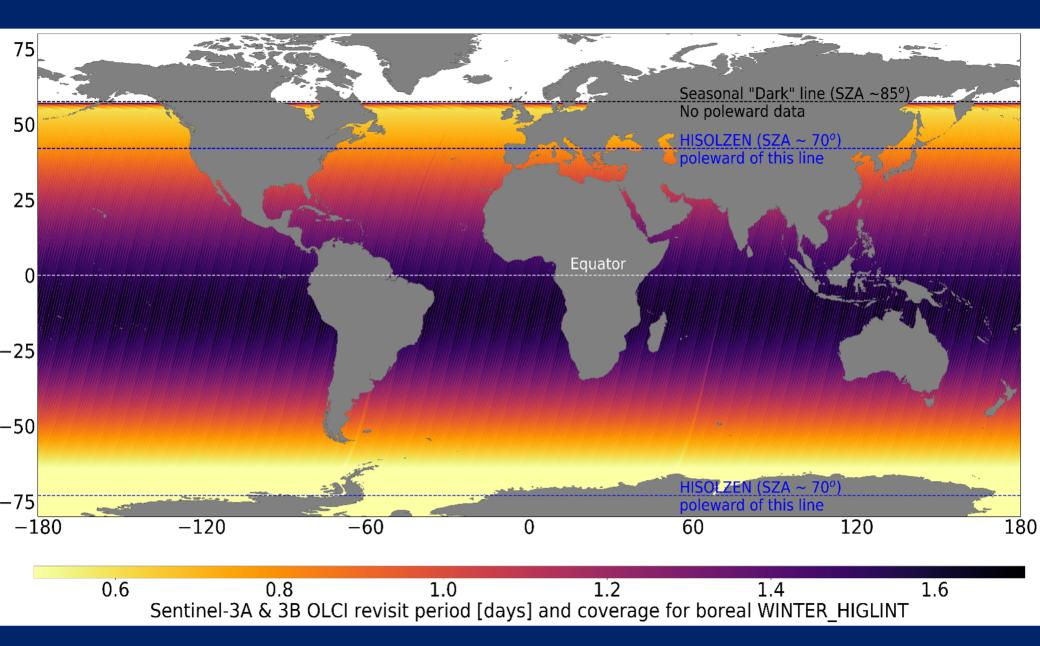
S-3A plus S-3B – 1 day OLCI

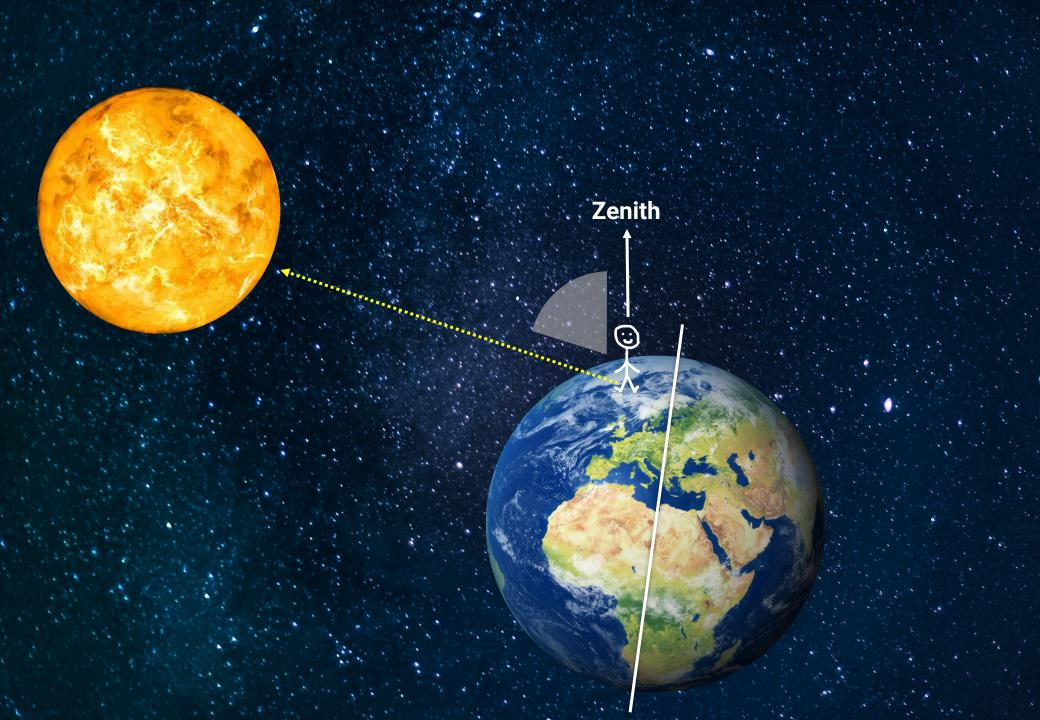


S-3A + S-3B – 3 day OLCI

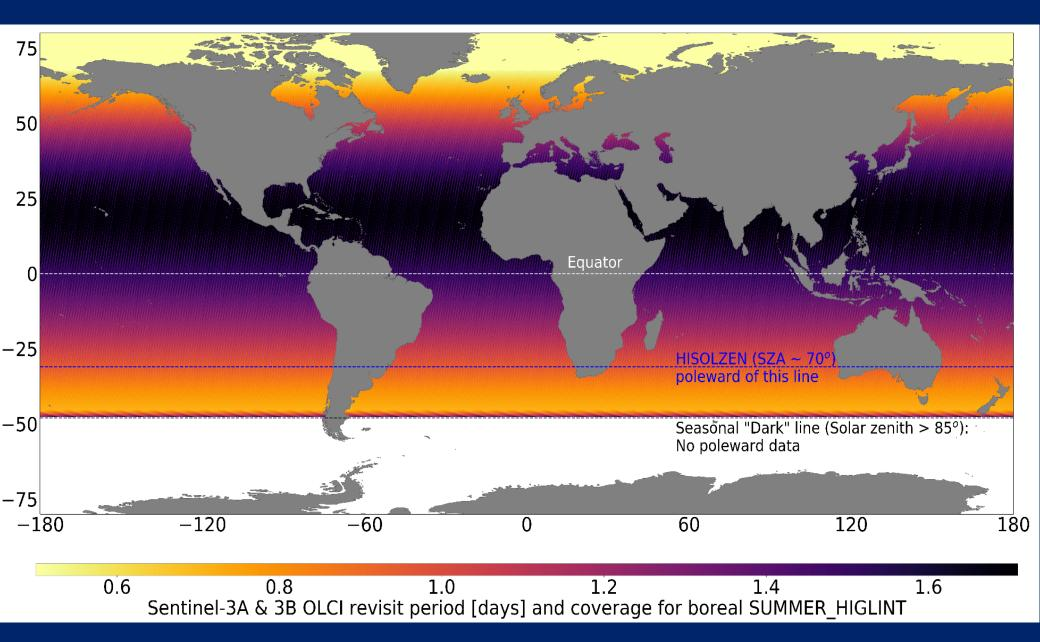


Coverage maps: OLCI Northern Hemisphere winter





Coverage maps: OLCI Northern Hemisphere summer

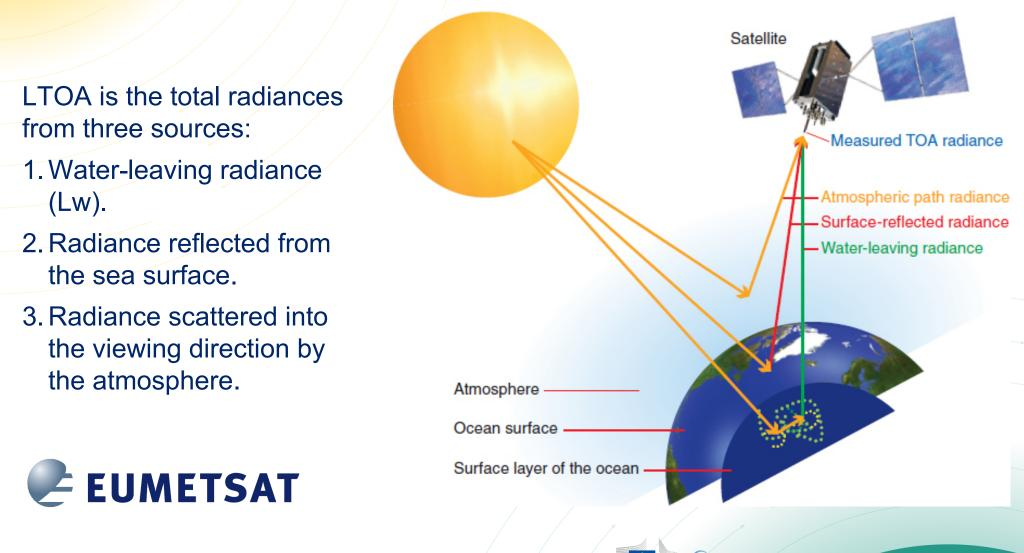


Remote Sensing of Water-Leaving Radiance

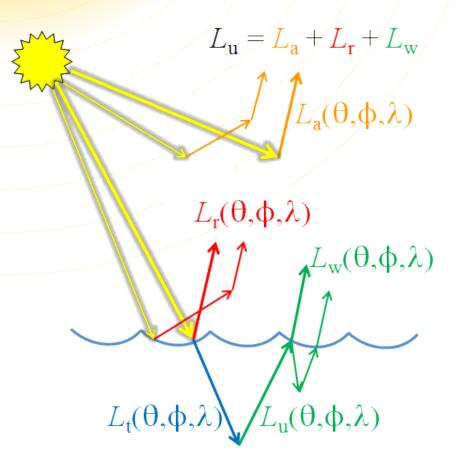
Satellite Deriving biological parameters from ocean Measured TOA radiance color measurements is a multi-stage process. Atmospheric path radiance Surface-reflected radiance Ocean colour sensors Water-leaving radiance measure the upwelling radiance at the top of the atmosphere (LTOA). Atmosphere Ocean surface Surface layer of the ocean **EUMETSAT**



Atmospheric Correction:



Atmospheric Correction:



- Desired measurement is Lw = ocean color = information on biological and chemical constituents in near-surface waters.
- To obtain Lw, it is necessary to remove the contributions of surface reflection and atmospheric path radiance from the measured total
- This is the **atmospheric correction**.




EUMETSAT Copernicus Marine Data Service

Earth Observation is complicated for many reasons...

Earth is cloudy, has seasons, and it has an atmosphere.

Sentinel-3A and 3B

- Operation of satellite
- Ground segment for:
 Data processing
 Data to services





Ocean Colour from Sentinel-3 OLCI


Spatial resolution: 300 m full resolution (FR) granules, 1km reduced resolution (RR) half-orbit dumps
Good SNR for ocean applications with 21 spectral bands
With S-3A and S-3B < 3 day revisit

Band #	λ center	Width	Lmin	Lref	Lsat	SNR@Lref	
	nm	nm	W/(m ² .sr.µm)	W/(m ² .sr.µm)	W/(m ² .sr.µm)		Scrambling Window
Oal	400	15	21.60	62.95	413.5	2188	Assembly
Oa2	412.5	10	25.93	74.14	501.3	2061	Sun Baffle Camera
Oa3	442.5	10	23.96	65.61	466.1	1811	
Oa4	490	10	19.78	51.21	483.3	1541	Earth Panel Optical Bench
Oa5	510	10	17.45	44.39	449.6	1488	West Panel East Panel
Oa6	560	10	12.73	31.49	524.5	1280	
Oa7	620	10	8.86	21.14	397.9	997	
Oa8	665	10	7.12	16.38	364.9	883	Calibration
Oa9	673.75	7.5	6.87	15.70	443.1	707	Mechanism
Oa10	681.25	7.5	6.65	15.11	350.3	745	
Oal1	708.75	10	5.66	12.73	332.4	785	
Oa12	753.75	7.5	4.70	10.33	377.7	605	VAM
Oa13	761.25	2.5	2.53	6.09	369.5	232	
Oa14	764.375	3.75	3.00	7.13	373.4	305	FPA Radiator & Heat pipes
Oa15	767.5	2.5	3.27	7.58	250.0	330	a Heat pipes
Oa16	778.75	15	4.22	9.18	277.5	812	Baseplate & Fixation
Oa17	865	20	2.88	6.17	229.5	666	I/F to Platform OLCI Electronic Unit
Oa18	885	10	2.80	6.00	281.0	395	VAM Radiator & Radiator
Oa19	900	10	2.05	4.73	237.6	308	& Heat pipes
Oa20	940	20	0.94	2.39	171.7	203	
Oa21	1020	40	1.81	3.86	163.7	152	

EUMETSAT Copernicus Marine Data Service

Global Level 1 data & Marine Level 2 data products

- Daily, highest resolution (sensor specific, native).
- NRT/ STC/ NTC
- Level 1: allows user to implement custom processing.
- Level 2: atmospheric correction applied, and geophysical products are provided as standard.

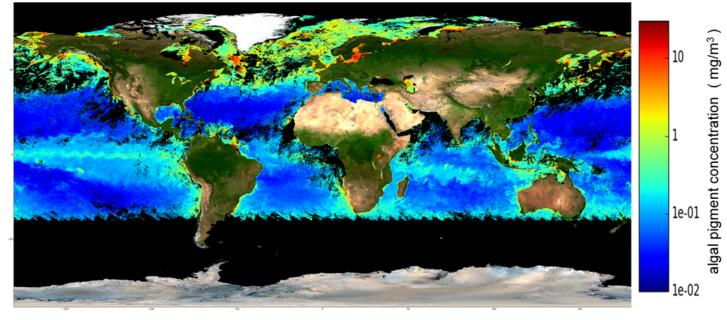




OLCI L2 products available through CMDS:

Sentinel-3A OLCI algal pigment concentration

14-27 June 2017, 14-day composite, OC4ME clear water algorithm



- Chlorophyll-a concentration (CHL)
- Total Suspended Matter (TSM)
- Absorption of Gelbstoff & detritus (a_dg)
- Diffuse attenuation coefficient (Kd_490)
- Photosynthetically active radiation (PAR)

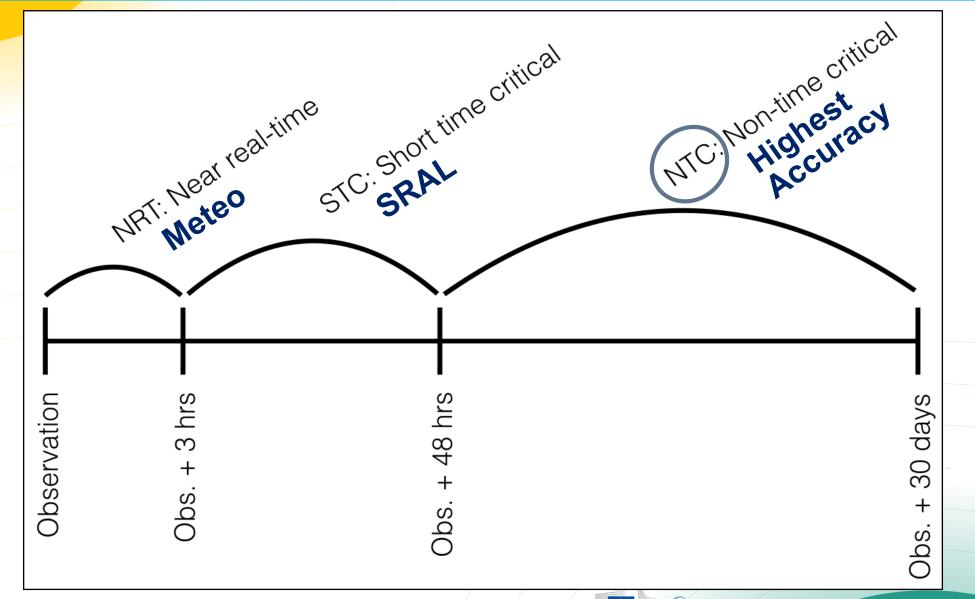
Sentinel-3 Data Processing Levels

Level	Description				
Level 0	Reconstructed, unprocessed instrument and payload data at full resolution, with communications artefacts removed.				
Level 1	Reconstructed, unprocessed instrument data at full resolution, time- referenced, and annotated with ancillary information.				
Level 2	Derived geophysical variables at the same resolution and location as Level 1 source data. Often involves atmospheric correction.				
Level 3	Variables mapped on uniform space-time grid scales, usually with some completeness and consistency. Except topography (L4)				
Level 4	Model output or results from analyses of lower-level data (e.g., variables derived from multiple measurements).				

NOTE: There are differences in how parts of the remote sensing community define processing levels.



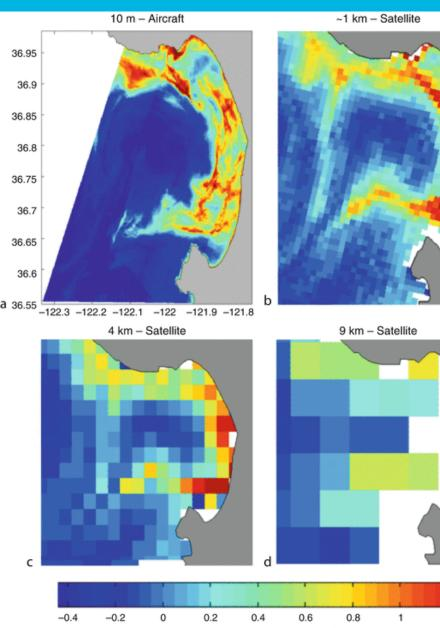
Timeliness and Data Accuracy



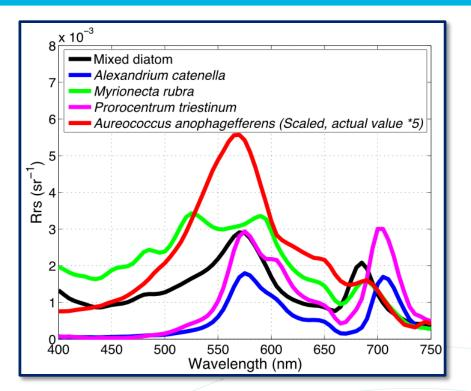
Important characteristics for OC sensors

1.2

14




log Chlorophyll a (mg m-3)



RESOLUTION, RESOLUTION.... SENSITIVITY!

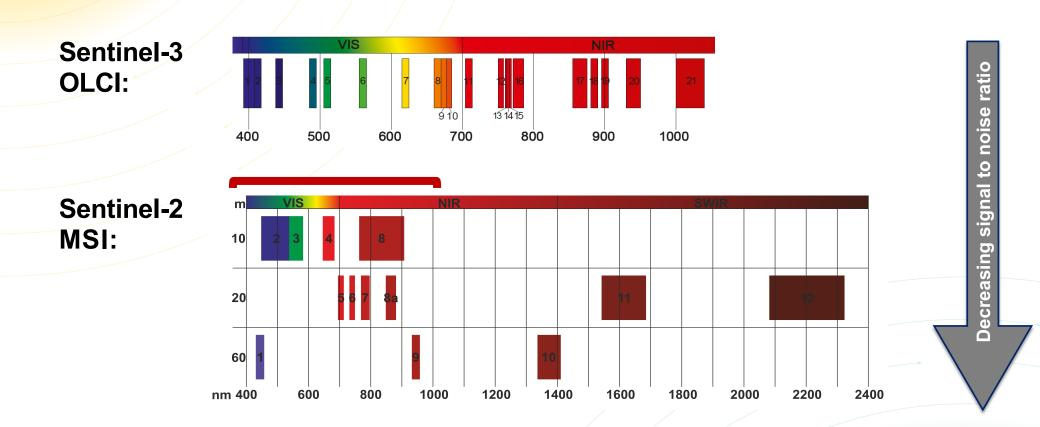


Spatial and spectral resolution



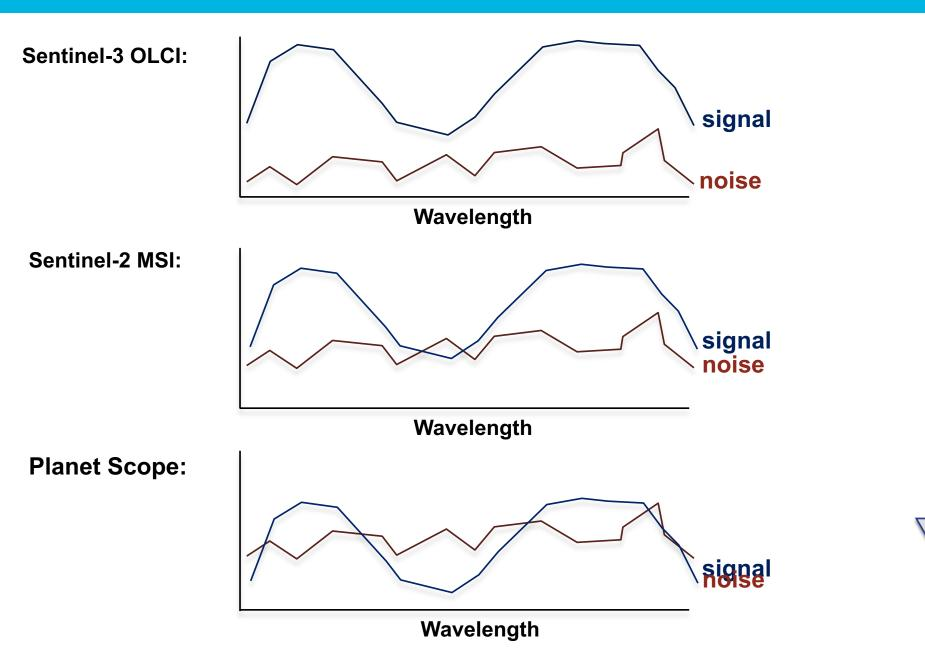


Spatial & spectral resolution: comparisons



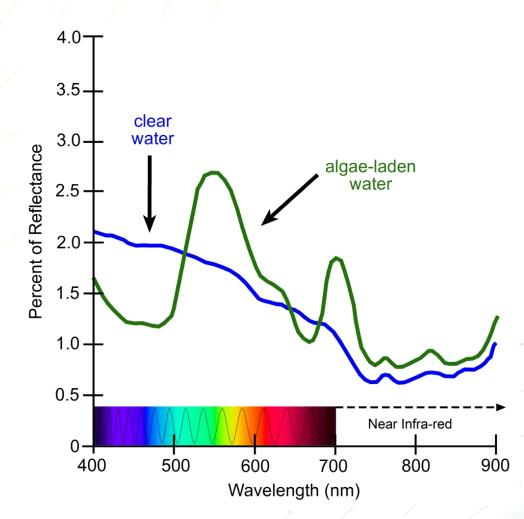
Commercial PlanetScope: Red, Green, Blue, (1 x NIR)

Spatial and spectral resolution: comparisons

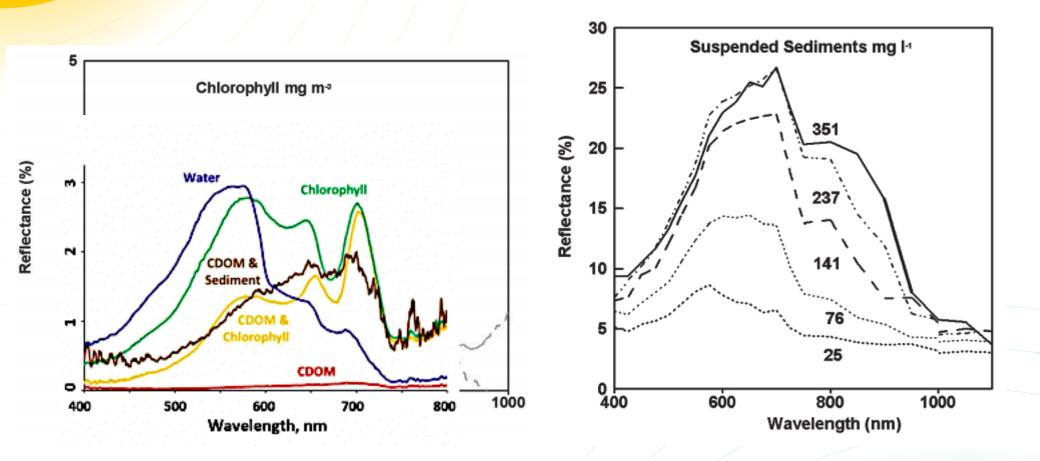


Decreasing signal to noise ratio

Spectral Signatures of in-water Constituents:



Spectral Signatures of in-water Constituents:

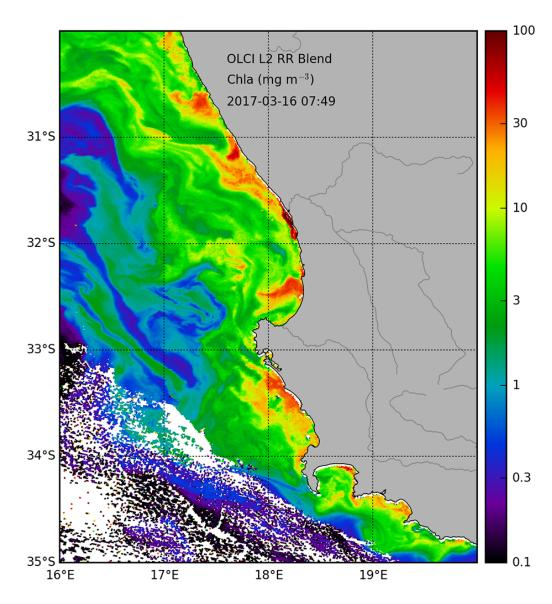


Monitoring Harmful Algal Blooms (HABs)

OLCI [Chlorophyll-a]

- Full Resolution (FR) 300m Reduced Resolution 1km.
- 21 spectral bands (RGB to SWIR).
- Good Signal to Noise Ratio.
- >3 day revisit time with paired S-3A and S-3B.
- Measures to 1 optical depth

 determined by what is
 mixed in the surface waters.



Marine Environment Monitoring Service

- Copernicus Marine Environment Monitoring Service: CMEMS
- CMEMS provides products and services for marine applications, using data from:
 - The Sentinels
 - Historic and third-party missions
 - Physical and biogeochemical models
 - in situ data.
- Other services also support the marine domain, including the Emergency, Climate & Security Services.

https://www.eumetsat.int/olci





SEA SURFACE HEIGHT





Pollutant transport Ice detection **Oil pollution** Internal waves **Biological transport** (blooms, genetics)

Essential Climate Variables Climate Model Assimilation Marine Spatial Planning **Disaster response** Plume dynamics Insurance Risk Aquaculture ENSO Bio-

Eddies Ocean currents

Storm dynamics

Maritime safety

Thermocline Weather forecasting

> productivity **Coral bleaching** toxins Human health

HAB

formation

SEA SURFACE TEMP










OCEAN COLOUR



Thank you!



OC-CCI animation: Dr Thomas Jackson PML